



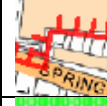






Ilkley Neighbourhood Development Plan Preferred Option – Policies Map Key

	INDP2 Housing Site Allocations
	INDP3 Protecting and Enhancing Community Facilities
	INDP4 Protecting and Enhancing Recreation Facilities
	INDP5 Allotments and Community Gardens
	INDP7, INDP8 and INDP9 Conservation Areas
	INDP11 Local Green Space
	INDP12 Green Corridors
	INDP22 Economy and Employment – Allocated Site
	INDP22 Economy and Employment – Protected Sites